AGENDA REGULAR DRAINAGE MEETING April 24, 2019 1:00 PM

- 1. Open Meeting
- 2. Approve Agenda
- 3. Approve Minutes

Documents:

4_10_2019 - MINUTES.PDF 4_17_2019 - MINUTES.PDF

4. Approve Claims For Payment Pay Date of Friday, April 26, 2019.

Documents:

PAYABLES-DRAINAGE PUBLICATION.PDF

5. Approve 2019 Drainage Assessments

Documents:

2019 ASSESSMENTS.PDF

6. DD 78 - Approve Work Order #246

Documents:

DD 78 WO 246 MAP.PDF DD 78 WO 246.PDF

7. Big Four Main- Approve Work Order #247

Documents:

DD BIG 4 MAIN WO 247 MAP.PDF WOR 247.PDF

8. DD 100- Approve Work Order 248

Documents:

WOR 248.PDF DD 100 WO 248.PDF

9. DD 148- Acknowledge Receipt Of Petition And Set Hearing Date

Documents:

DD 148 PETITION.PDF

10. DD 25- Discuss, With Possible Action, Temp Patch

Documents:

DD 25.PDF

11. DD 9- Discuss, With Possible Action, Repair Summary

Documents:

6735-REPAIR-SUMMARY_2019_04_19.PDF

- 12. Other Business
- 13. Adjourn Meeting

REGULAR DRAINAGE MEETING

4/10/2019 - Minutes

1. Open Meeting

Hardin County Drainage Districts Board of Trustees Chairperson, Renee McClellan, opened the meeting. Also present were Trustees, Lance Granzow and BJ Hoffman; Landowner Scott Thompson Lee Gallentine and Zeb Stanbrough with Clapsaddle-Garber Associates (CGA); Drainage Clerks, Becca Junker and Tina Schlemme.

2. Approve Agenda

Hoffman moved, Granzow seconded to approve the agenda as presented. All ayes. Motion carried.

3. Approve Minutes

Hoffman moved, Granzow seconded to approve the minutes of the March 27, 2019 regular drainage meeting, the March 27, 2019 DD 56 hearing on engineer's report on improvements to main and the March 27, 2019 DD 148 landowner meeting. All ayes. Motion carried.

4. Discuss, With Possible Action, IRUA Update

Discussion was had regarding how to move forward with the outstanding utility permits. Hoffman moved to instruct CGA to do their due diligence to come up with a compromised list of risk to the best of their knowledge that the Trustees can work with IRUA to move forward. Granzow seconded. All ayes. Motion carried.

5. DD 165 & DD 146 - Discuss, With Possible Action, McDowell Bid

Gallentine stated that following the rejection of the bid for DD 148 Pederson Excavating would not be able to do the projects for DD 165 and DD 146 at the price they had included within the original bid. Gallentine reached out to McDowell and Sons and they were willing to do the small projects for the same price from the original bid and they were the only other bid for the original project. Gallentine asked the Trustees if they would like to send the small projects back to be rebid or if they want McDowell and Sons to complete the project. Since the larger portion of the bid was rejected, the two smaller projects are both under the bid threshold so they do not have to go back to lottery.

Hoffman motioned to award McDowell and Sons the repair of DD 165 at \$14,950.00 and DD 146 at \$10,240.00. Granzow seconded. All ayes. Motion carried.

6. Discuss, With Possible Action, Future Work With R & D Customs

Gallentine informed the Trustees that Randy Brown emailed him earlier in the month asking where he should send the invoices for the work he had done (but not completed) for DD 148. There was discussion on whether or not R & D Customs is a responsible contractor because there were complaints from landowners on this project not being completed and being left open for a long period of time. Hoffman motioned to put in writing, for Randy to remain on the lottery list he needs to request to be put on the agenda to come before the Trustees and explain his intentions for working with the county. Granzow seconded. All ayes. Motion carried.

The Trustees asked that Gallentine look into R & D Customs invoices and compare them to the time that CGA put into the project and with what McDowell & Sons charged the district for finishing the repair. The Trustees want this comparison before paying the invoices sent over by R & D Customs.

7. DD 128 - Discuss, With Possible Action, Update And Possible Modifications

Gallentine requested draft a change order per Dean Bright and Hands On Excavating's request. Hoffman motioned to approve and Granzow seconded. All aye. Motion carried.

Gallentine updated the Trustees that there will be future business regarding possibly plowing in a dual wall 8 inch tile instead of digging in the 8 inch dual wall. Gallentine is waiting on more information from the contractor before bringing this issue up for a motion.

8. DD 55-3 Lat 9 - Discuss, With Possible Action, Contractor Update

Thompson reported his findings to the Trustees. Thompson dug 8 feet deep, 25 feet to the West from where there was bubbling and 15 feet East. They found that the tile runs almost parallel with the road but could not find where it crosses the road North and South. Gallentine mentioned that his understanding was that Thompson was going to call CGA when he was going to be digging so that they could use their tile locator to locate the tile. Without the tile locator there is no clear indication whether or not the tile is district tile or private tile.

Hoffman moved to have CGA go to the job site where Thompson dug the holes with their tile locator and locate the tile and report back to the Trustees the determination of the ownership of the tile. Granzow seconded. All ayes. Motion carried.

The Trustees also addressed Buntes waterway and how to move forward. After much discussion is was decided that there needed to be clarification with all parties involved on what the next step is going to be. Hoffman moved to have the Drainage Clerk verify with Gehrke's that they will be working on this project. Once verified, Schlemme was going to reach out to Curt and update him with the status of the project. Granzow seconded. All ayes. Motion carried. Hoffman then made a second motion to have CGA go out and look at any damage that has been done to Thompsons property due to the district facilities and report back what further action the Trustees can do to prevent further damage. Thompson does not want CGA to involve the district and the Trustees took that into consideration. Granzow then seconded the motion. All ayes. Motion carried.

9. DD 143- Set Landowner Meeting Date And Time

Hoffman moved, Granzow seconded to approve the landowners meeting for Wednesday, April 24, 2019 at 2:00 pm in the large courtroom in the upper level of the Hardin County Courthouse. Granzow asked that on the mailings it was explained that what they wanted to do is not legal and if landowner cannot attend the meeting they email or mail their decision. All ayes. Motion carried.

10. Other Business

DD 131- Junker asked for guidance on how to bill the DD 131 reclassification. The Trustees agreed that per code, the reclassification is to be billed in full to DD 131 Main.

DD 34- Will be placed back into the lottery. Schlemme to call Craig Johnson with update.

11. Adjourn Meeting

Hoffman moved, Granzow seconded to adjourn the meeting. All ayes. Motion carried.

REGULAR DRAINAGE MEETING

4/17/2019 - Minutes

1. Open Meeting

Hardin County Drainage District Board of Trustees Chairperson, Renee McClellan, opened the meeting. Also present were Trustee, Lance Granzow; Lee Gallentine and Heather Thomas with Clapsaddle-Garber Associates (CGA); Drainage Clerk, Becca Junker. Absent: BJ Hoffman

2. Approve Agenda

Granzow moved, McClellan seconded to approve the agenda as presented. All ayes. Motion carried.

3. Approve Claims For Payment

Granzow moved, McClellan seconded to approve the claims for payment with pay date of Friday, April 19, 2019. All ayes. Motion carried.

DD 21 Reclassification	Clapsaddle-Garber Assoc	\$4,276.20
DD 38 Ongoing Repairs	Williams Excavation LLC	\$7,425.00
DD 38 Clean silt out of setting holes	Williams Excavation LLC	\$746.00
DD 56 Generation of Supplemental Report	Clapsaddle-Garber Assoc	\$2,899.00
DD 123 Construction Ovserv for Repair to Sinkhole	Clapsaddle-Garber Assoc	\$6,865.35
DD 131 Review & Attendance for Reclassification	Clapsaddle-Garber Assoc	\$1,413.80
DD 148 Bid Letting for Open Ditch Cleanout	Clapsaddle-Garber Assoc	\$1,490.11

4. DD 26 - Discuss, With Possible Action, Project Update Gallentine informed the Trustees that he had been in contact with Dan Olsen, OSP Manager of Finley Engineering last October regarding the margin GPS coordinates so that they could be put into a map. Gallentine reached out to Olsen a couple weeks ago for an update and was told that the files he sent were not compatible with their system. Gallentine then offered to send the information in a different format and Olsen wanted to know how much that would cost. Trustees agreed there was no action necessary at this time.

5. DD 26 Lat 4 - Discuss, With Possible Action, Engineers Concern On 2015 Repair Summary

Thomas presented the minutes from the Landowner meeting from October 25, 2017:

"After introductions were made, Peterson stated the drainage problems occurring south of 190th Street and between C Avenue and D Avenue. He would like to see the old and new tiles hooked together. It was stated an alternative would be to abandon the newer tile and replace the old tile with 30" pipe. It was discussed whether this would constitute as an improvement or not. Thomas stated she would have to research the plans to give a definite opinion. It was agreed that Thomas would review the televising and report back with options on how to proceed. McClellan moved, Granzow seconded to instruct CGA to investigate the district and propose options for resolving the drainage problems. All ayes. Motion carried."

Thomas then referenced the August 8, 2018 minutes:

"Schlemme stated that landowner, Paul Peterson, has requested the current project be put on hold. Thomas stated that she has completed some calculations but no formal report has been created. She estimated approximately \$1,200 has been charged but not billed and to complete the report would cost an additional \$3,000.

She stated that the tile is flowing and working at this point. Granzow moved, McClellan seconded to place the project on hold and not do a report until landowners request. Schlemme is to inform the landowners via email of the change. All ayes. Motion carried."

Granzow moved to address the minutes from October 25, 2017 Landowner Meeting and the minutes from August 8, 2018 yearly, unless a sinkhole presents itself and needs addressed. McClellan seconded. All ayes. Motion carried.

6. DD 148 - Discuss, With Possible Action, Repair Summary

Discussion was had regarding the repair summary of the project Randy Brown started and McDowell & Sons finished. Gallentine is still reviewing invoices and will hopefully be getting an update sent to Junker by next weeks meeting.

The recommendation for the silt in the ditch from CGA is to get the silt cleaned out. Gallentine mentioned that if the silt it not cleaned out and does build up, it will be very expensive to jet clean out. During the Landowners Meeting on March 27, 2019, the landowners refused the lowest bid and requested a petition to take over the management of their district.

With CGA's recommendation in mind, the Trustees decided there would be no action taken at this time.

7. DD 57 And 134 - Discuss, With Possible Action, Outstanding Scans

Junker informed the Trustees that while doing assessments this year, it was brought to her attention that there was an outstanding balance of \$300 for DD 57 and \$300 for DD 134 from 2016 when Ryken Engineering took scans of the district maps. Junker requested this gets paid for out of the Trustees budget. Granzow moved to pay out of the Trustees budget, McClellan seconded. All ayes. Motion carried.

Granzow then stated that at some point there needs to be an assessment of all districts so that there is always a positive balance in all district accounts so that the Trustees budget is not paying for all these expenses, as the Board of Supervisors budget is not district.

Granzow then asked if there was a benefit of keeping the original copies of the maps that were scanned in 2016 in the Hardin County Courthouse or if they could be moved to Iron Mountain. Gallentine suggested they stay in the County just in case there is a blurred scanned image and the original is needed for clarification. In the past two years it has not been a problem so he then deferred the decision to Tina Schlemme and Becca Junker. Junker said she would discuss with Schlemme.

8. Drainage District Signs- Update

Junker informed the Trustees that she has reached out to John Tjarks and he has been in contact with his vendors. He is still waiting to hear back from two but once he hears back he will forward that information to Junker. Tjarks did mention possibly using carsonite markers rather than sleeves over poles. Trustees agreed there is no action to take at this time and advised Junker to keep them informed with any updates.

9. Other Business

DD 22: Granzow and Gallentine had a discussion about the disconnect that goes under the road. Granzow asked if Randy Madden had gotten into contact with Gallentine and he had left a message. Madden was looking for an update and Gallentine said he would be calling Madden back soon.

DD 123: Pay Estimate No. 2: Gallentine emailed Junker a Pay Estimate yesterday afternoon (4/16/19) after the agenda was posted requesting a payment of \$21,678.12 to Hands On Excavating, LCC from DD 123 on April 19, 2019. Granzow moved to pay Hands On Excavating, LLC, McClellan seconded. All Ayes. Motion Carried.

10. Adjourn Meeting

Granzow moved, McClellan seconded to adjourn the meeting. All ayes. Motion Carried.

Professional Advice on Classification Questions Reclassification of Main Open Ditch & Tiles The Davis Brown Law Firm\$ 750.00Clapsaddle-Garber Assoc\$ 6,694.00

		Amount				
District	Fund#	Needed	Am	nount Levied	% Levied	Waivers
DD 95	51119	\$ 38,018.93	\$	41,000.00	395.044%	10 Year
DD 102	51124	\$ 7,566.03	\$	10,000.00	84.236%	10 Year
DD 110 (trustee)	51128	\$ 745.24	\$	1,000.00	3.953%	10 Year
DD 119	51134	\$ 396.31	\$	700.00	5.159%	10 Year
DD 131 MAIN	51146	\$ 13,468.69	\$	16,000.00	32.000%	10 Year

Approved Date

Renee McClellan, Chairman

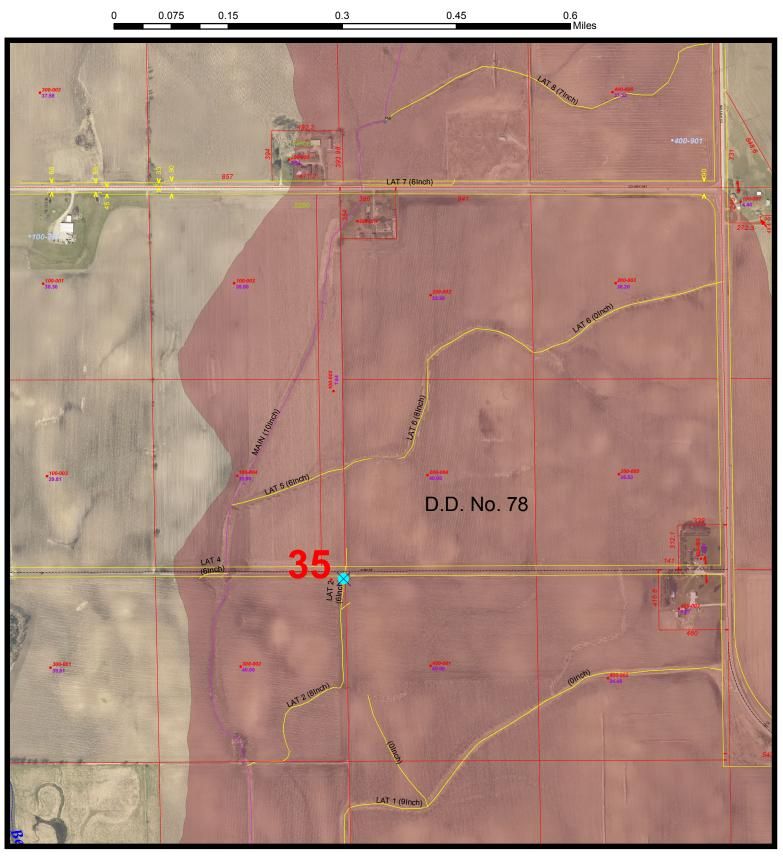
Lance Granzow, Supervisor

BJ Hoffman, Supervisor



Hardin County Auditor's Office





The Data is provided "as is" without warranty or any representation of accuracy, timeliness or completeness. The burden for determining accuracy, completeness, timeliness, merchantability and fitness for or the appropriateness for use rests solely on the requester. Hardin County makes no warranties, express or implied is to the use of the Data. There are no implied warranties of merchantability or fitness for a particular purpose. The requester acknowledges and accepts the limitations of the Data, including the fact that the Data is dynamic and is in a constant state of maintenance, correction and update. Cadastral Data represents land ownership, but does not define it. This Data does not replace a legal survey.



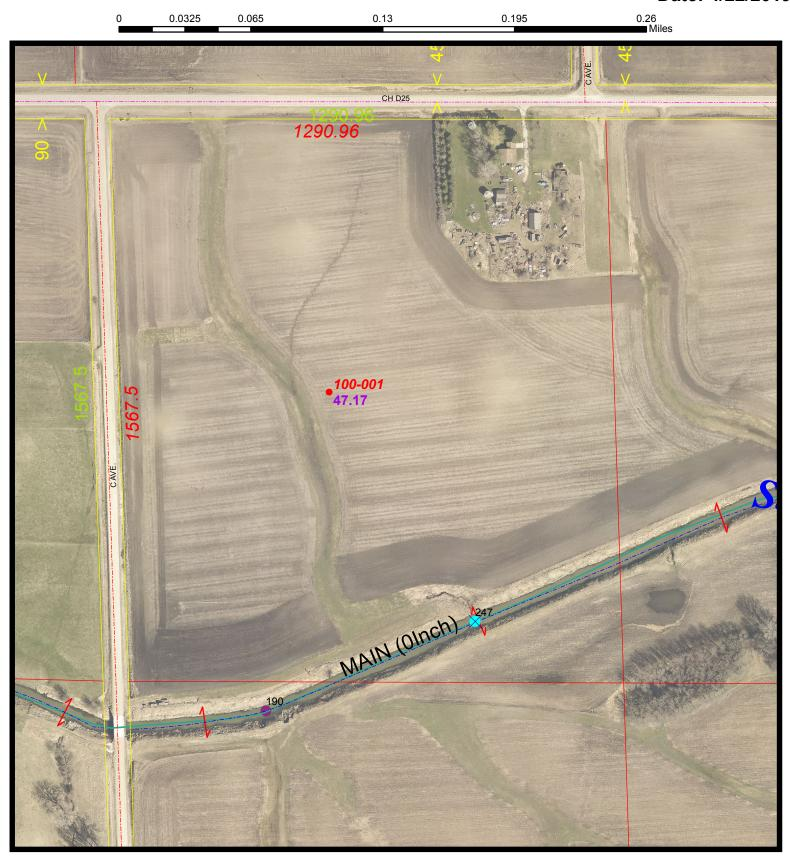
Drainage Work Order Request For Repair Hardin County

Date:	4/17/2019				
Work Order #:	WO00000246				
Drainage District:	DDs\DD 78 (51107)				
Sec-Twp-Rge:	35-88-20	Qtr Sec:	NE SW		
Location/GIS:	88-20-35-300-002				
Requested By:	Richard Gehrke				
Contact Phone:	(641) 373-0015				
Contact Email:					
Landowner (if different):					
Description:	DD 78 Ponding proble	ems at cent	er of section. Woi	rse since repaired tile to the North.	
Repair labor, material	s and equipment:				
					-
					-
					-
Repaired By:				Date:	
				Handin County Auditoria Office	
Please reference work order # and send statement for services to:			services to:	Hardin County Auditor's Office Attn: Drainage Clerk	
				1215 Edgington Ave, Suite 1	
				Eldora, IA 50627	
				Phone (641) 939-8111	
				Fax (641) 939-8245	
For Office Use Only					
Approved:				Date:	-



A-HAR





The Data is provided "as is" without warranty or any representation of accuracy, timeliness or completeness. The burden for determining accuracy, completeness, timeliness, merchantability and fitness for or the appropriateness for use rests solely on the requester. Hardin County makes no warranties, express or implied is to the use of the Data. There are no implied warranties of merchantability or fitness for a particular purpose. The requester acknowledges and accepts the limitations of the Data, including the fact that the Data is dynamic and is in a constant state of maintenance, correction and update. Cadastral Data represents land ownership, but does not define it. This Data does not replace a legal survey.




Drainage Work Order Request For Repair Hardin County

Date:	4/22/2019	
Work Order #:	WO0000247	
Drainage District:	DDs\Big 4 Main (51193)	
Sec-Twp-Rge:	Qtr Sec:	
Location/GIS:		
Requested By:	Hands On	
Contact Phone:		
Contact Email:		
Landowner (if different):		
Description: Repair labor, materia	Big 4 Main - Bank washed out about 350 yards of the S. Fork/Big 4 Main	
Repaired By:		Date:
	k order # and send statement for services to:	Hardin County Auditor's Office Attn: Drainage Clerk 1215 Edgington Ave, Suite 1 Eldora, IA 50627 Phone (641) 939-8111 Fax (641) 939-8245
For Office Use Only		
Approvea:		Date:



Drainage Work Order Request For Repair Hardin County

Date:	4/22/2019		
Work Order #:	WO00000248		
Drainage District:	DDs\DD 100 (51122)	
Sec-Twp-Rge:	87-21-10	Qtr Sec:	
Location/GIS:			
Requested By:	Denny Balvanz		
Contact Phone:	(515) 689-6679		
Contact Email:			
Landowner (if different):			
Description: Repair labor, materia	the south and west possibly be private. lottery.	of the headwall. Appears to	ook and they can repair if next on
Repaired By:			Date:
Please reference wor	rk order # and send s	tatement for services to:	Hardin County Auditor's Office Attn: Drainage Clerk 1215 Edgington Ave, Suite 1 Eldora, IA 50627 Phone (641) 939-8111 Fax (641) 939-8245
Approvea:		·······	Date:



The Data is provided "as is" without warranty or any representation of accuracy, timeliness or completeness. The burden for determining accuracy, completeness, timeliness, merchantability and fitness for or the appropriateness for use rests solely on the requester. Hardin County makes no warranties, express or implied is to the use of the Data. There are no implied warranties of merchantability or fitness for a particular purpose. The requester acknowledges and accepts the limitations of the Data, including the fact that the Data is dynamic and is in a constant state of maintenance, correction and update. Cadastral Data represents land ownership, but does not define it. This Data does not replace a legal survey.

PETITION

FILED

To the Honorable Board of Supervisors,	Ì	Drainage District	APR 1 8 2019
Hardin County, Iowa)	No. 148	HARDIN COUNTY AUDITOR

We, the undersigned petitioners, respectfully state that we are owners of land within Hardin County Drainage District No. 148, more particularly described and defined in the permanent drainage record of said district on file in the office of the County Auditor, Hardin County, Iowa. We request that said Drainage District be placed under the control and management of a board of three trustees to be elected by the persons owning land in the district, as defined in Code of Iowa §468.500.

(e) 641-373-0750 A Edeal Stelins and iuler

FILX.

Marie Ramever Bran for Meiper David <u>Keninaer</u> Kenneth Smith Jim Bartling Ilolene line lina William H. Hatter Kent Holmaand Chaze Ellingson Josh Ainley and and a second second

Ainley, Joshua D & Kandice C	\checkmark
Bartling Land & Livestock, Inc	
Bartling, James F & Nancy K	
Bennett, Jayne A; Stalzer, Dennis L & Johnson, Susan M	
Bonewitz, Michael Bonewitz, Beverly	
Ellingson, Chase B	
Enslin, Marcia	· ·
Enslin, Marcia Enslin, Paul	
Flying Eagle, Inc	
Halter, William H Halter, Patty S	· · ·
Hansen Farms, LC	
Hardin County Roads	
Holmgaard, Kent Horace - 1/2 Holmgaard, Kent Horace - Contract -	1/2
Ibeling, Will Robert Ibeling, Jolene Dianne	
Keninger, David L. Keninger, Barbara J	
Kuper Family Living Trust	
Miller, Dorothy Ann	
Morton, John Brandt, Ashley	
Muller, Harold J Muller, Debra L	
Pieper, Brandon A	
Pieper, Brandon A Pieper, Lisette C	
Rameyer, Marie K Revocable Trust	
Rameyer, Marie K Revocable Trust, etal-1/2 Knipfel, Patricia K-1/3;	Rameyer, Robert-1/6 🗸
Rameyer, Randy M	
Smith, Kenneth E Smith, Mary C	
Stalzer, Mark A	
Thomas, Jacob R Ibeling, Janelle	
Vanderloo, Lance E - Trust	· ✓ -
	(15)

Becca Junker

From: Sent: To: Cc: Subject: Lee Gallentine <LGallentine@cgaconsultants.com> Thursday, April 18, 2019 2:36 PM Tina Schlemme jasonmar@netins.net; Becca Junker RE: DD 25

Tina,

You are correct, it is scheduled to be repaired as part of the current project that was awarded to McDowells earlier this spring. However, if a temp patch needs installed, that certainly could be done with authorization of the District Trustees. Just let me know what the District Trustees decide. Thanks,

Lee O. Gallentine, PLS & PE Vice President



Clapsaddle-Garber Associates, Inc. (CGA) 739 Park Avenue Ackley, Iowa 50601

Office:641-847-3273 Mobile: 515-689-5339 Igallentine@cgaconsultants.com www.cgaconsultants.com

Ackley | Ames | Cedar Falls | Marshalltown | Webster City

CLICK HERE to sign up for CGA news and updates!



From: Tina Schlemme <TSchlemme@hardincountyia.gov>
Sent: Thursday, April 18, 2019 10:04 AM
To: Lee Gallentine <LGallentine@cgaconsultants.com>
Cc: jasonmar@netins.net; Becca Junker <BJunker@hardincountyia.gov>
Subject: DD 25

Lee-

Jason called about a 10 foot hole in the field he farms for Leland Coburns that just keeps getting larger and larger. I stated that I believed this should be fixed this year with the current project, was that correct? If not, he would like to see a patch made and dirt brought in as a short term fix. I thought you'd also like to take note that additional dirt will probably need brought in if the project does continue for this year.

Thanks!

Drainage District:

9

Repair Summary:

- Tenant in SW¼ Section 6, Township 89 North, Range 22 West reported two blowouts/sinkholes on Main tile.
- Visually searched area and found one blowout/sinkhole, approximately 225 feet southeast of railroad right of way (see attached spot repair map).
- Tile blowout/sinkhole is missing one section of VCP tile and is 1/3 full of debris.
- Located Main tile upstream for 590'± and downstream for 1430'± from blowout/sinkhole.
- Upstream found broken VCP tile in sinkhole/blowout just downstream of railroad. The tile appears to have possibly been broken when fiber optic line was installed (see attached spot repair map).
- During location of main tile, excavated 7 observation holes. Excavation of one of the observation holes damaged a 4" private tile. Repaired private tile with 2'of 6" Dual Wall HDPE tile.
- Repaired first blowout/sinkhole with 18.3' of 15" Dual Wall HDPE tile with concrete collars.
- Repaired observation hole approximately 150' south railroad right of way with 6.25' of 15" Dual Wall HDPE tile with fabric wrapped joints.
- Filled holes as much as possible with on-site soil.
- Note: Contractor was changed midway through repairs from Randy Brown per 1-16-2019 Drainage Meeting minutes. McDowell and Sons Contractors completed the work after this date (see breakdown on attached).
- In April, backfilling of excavation was completed by McDowell with un-frozen soil.

Contractor Time and Materials (spent while CGA was on-site):

See attached Tabulated Contractor Time and Materials Sheet.

Additional Actions Recommended:

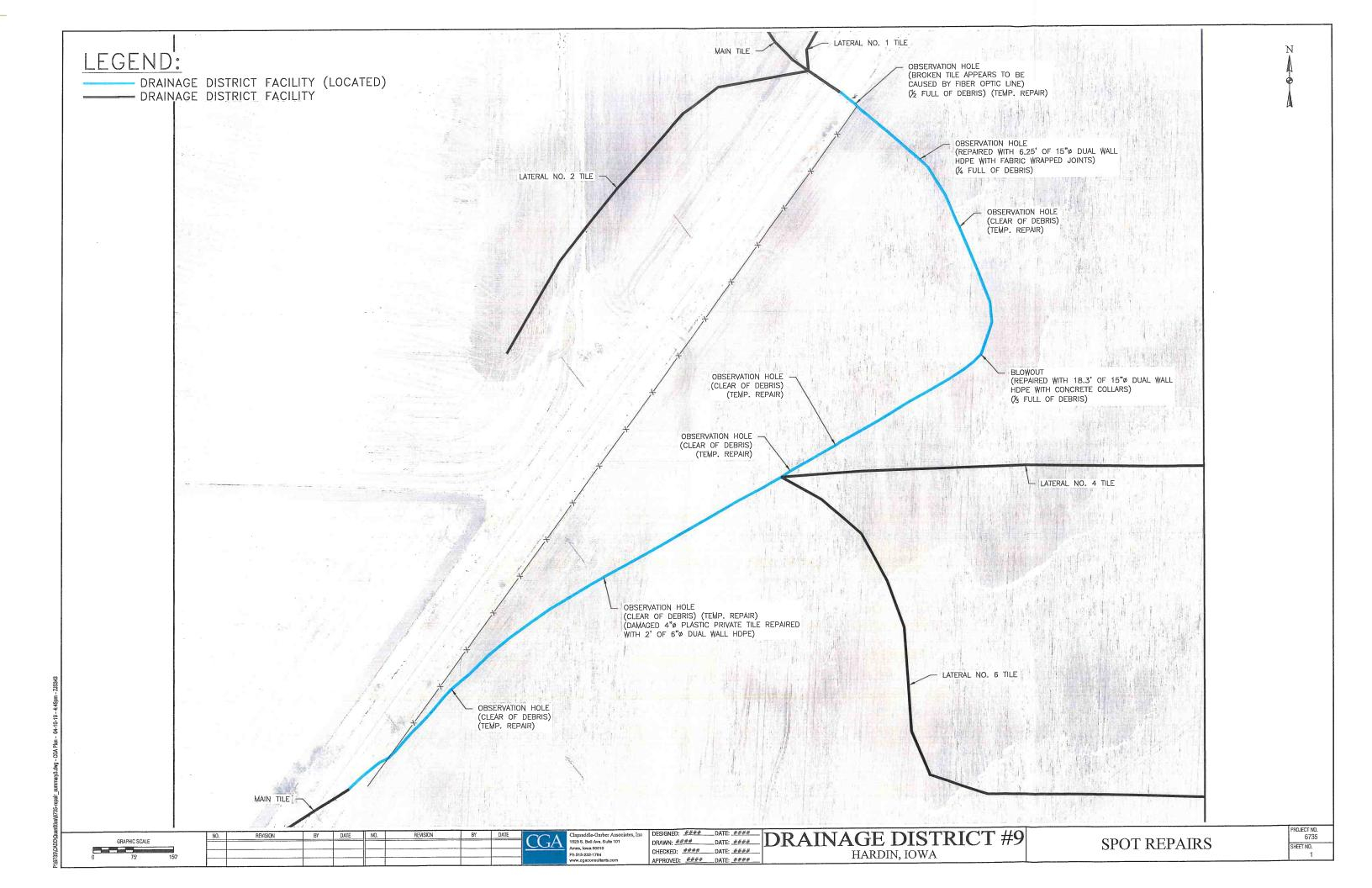
The unrepaired broken tile in the railroad right of way is severely limiting the drainage upstream and will eventually cause additional blowouts/sinkholes and ponding. Moving forward, we would recommend abandoning the current railroad crossing, install a new crossing meeting Union Pacific Railroad standards/permits to restore the drainage to its original design or install a bypass tile on the north side of the railroad right of way. Based on either of these options, it is my opinion that the construction cost would be well over \$50,000. This cost is high enough that a hearing and engineering report would be required.



Tabulated Contractor Time and Materials

Date	Totals	11/16/2018	11/19/2018	11/21/2018	11/23/2018	11/26/2018	11/16/2018 11/19/2018 11/21/2018 11/23/2018 11/26/2018 11/29/2018 3/8/2019	3/8/2019
Workman (hrs)	39	7	5.5	2.25	1	2.5	5.5	15
Backhoe (hrs)	17		5.5	2.25		1.25	2.75	ம
15" Dual Wall HDPE (ft.)	24.55						6.25	18.3
Concrete Collar (ea.)	2							2
				RD Cu	RD Customs			McDowell








Drainage Work Order Request For Repair Hardin County

Date:	10/26/2018				
Work Order #:	WO00000229	······			
Drainage District:	Drainage Districts \D	D 9 (51022)			
Sec-Twp-Rge:	06-88-21	_ Qtr Sec:	SW		
Location/GIS:	88-21-06-300-002		·		
Requested By:	Scott Renaud (Tenan	t)			
Contact Phone:	<u>(641) 751-4734</u>				
Contact Email:					
Landowner (if different):	Tom Roberts				
Description: Repair labor, material	500 yards southeast of except those around	of RR and ar blowouts.	other one NW	r water. Blowout approximately 300- of RR along fenceline. All crops are out	
Repaired By:				_ Date:	
Please reference work	order # and send stat	ement for s	ervices to:	Hardin County Auditor's Office Attn: Drainage Clerk 1215 Edgington Ave, Suite 1 Eldora, IA 50627 Phone (641) 939-8111 Fax (641) 939-8245	:
For Office Use Only				-	
Approved:	ur			Date:	



Hardin County Auditor's Office





The Data is provided "as is" without warranty or any representation of accuracy, timeliness or completeness. The burden for determining accuracy, completeness, timeliness, merchantability and fitness for or the appropriateness for use rests solely on the requester. Hardin County makes no warranties, express or implied is to the use of the Data. There are no implied warranties of merchantability or fitness for a particular purpose. The requester acknowledges and accepts the limitations of the Data, including the fact that the Data is dynamic and is in a constant state of maintenance, correction and update. Cadastral Data represents land ownership, but does not define it. This Data does not replace a legal survey.

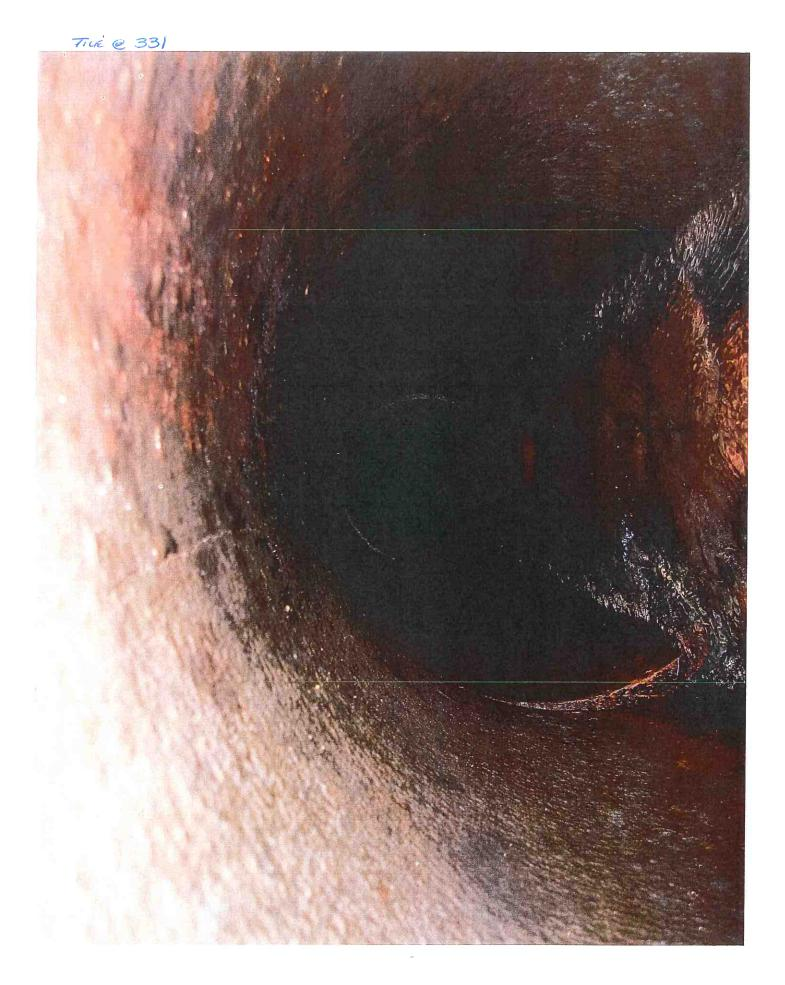
CONSTRUCTION ENGINEERING OBSERVATION REPORT	DATE:	11/13/18
PROJECT NUMBER: COUNTY, ROUTE, ROAD: LOCATION: <u>D25</u> , <u>RACINE</u> , <u>UPRR</u>	DAYS OF WEEK: SHEET NO.	S MT WTFS

DESCRIPTION OF WORK AND MATERIAL USED FOR EACH OPERATION, INCLUDING CONTRACTOR/SUE NAME, ITEM NO. AND LOCATION

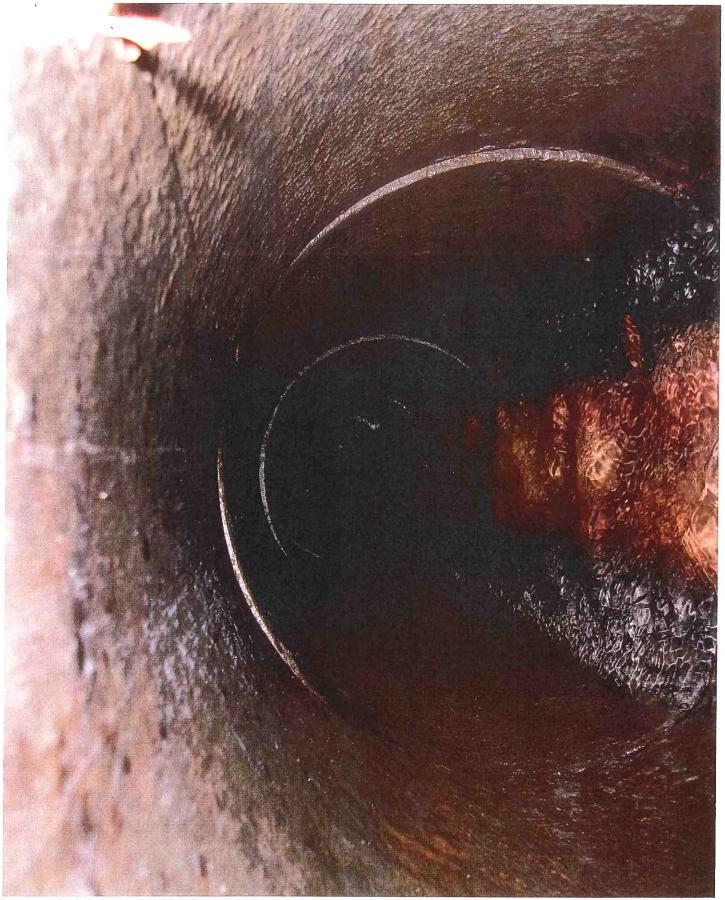
9:00 2 man SITE CRB. 0 TRIED BEVEHILE 344 15 cupy F WET E. 1142,40 HARVESTED BROWEN BY FIBEROPHE BEANS 340 E 15" CLAY THE EL 140,78 @ BLOW-007 3 Furmus EL. 1140. 330 F 15" CHAY EL 1134.95 CLEAN FF TREES STANDING DIER CORN EL 1137.99 . 1 (0041 18 87 JOB 10 RANDA BROWN C SITA RUBBRA SPECKHUR HELDER Tinn 200 LOCATING dawn STREAM WITH CACIE SINT 344 WATER ON w. SIDE RR SURFACE CORAININ THRU RR and To downstream The @ 344 BUT E IS dRY (OFFSRT INTHICE BROKEN INTAKE @ 341 BREHINE HAS . I Certify that the work described in this report was incorporated into this contract unless otherwise noted. Observer's Signature: Date Prepared: 11/16 18 Reviewed by: Engineer Date Reviewed

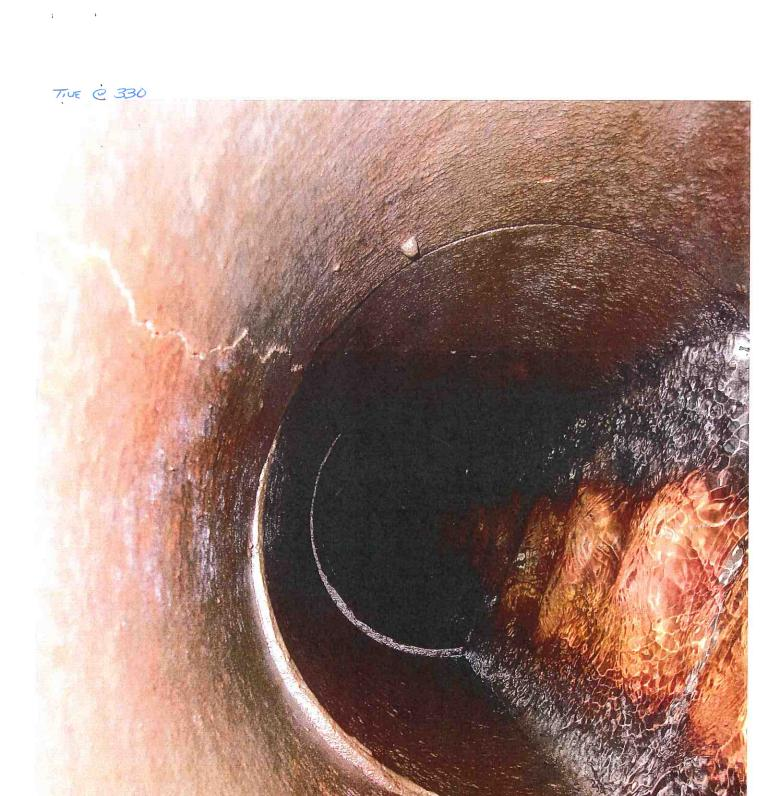
Users\Ryken Standard Forms and Procedures\Company Forms\Construction Engineering Observation Report (1)

11,






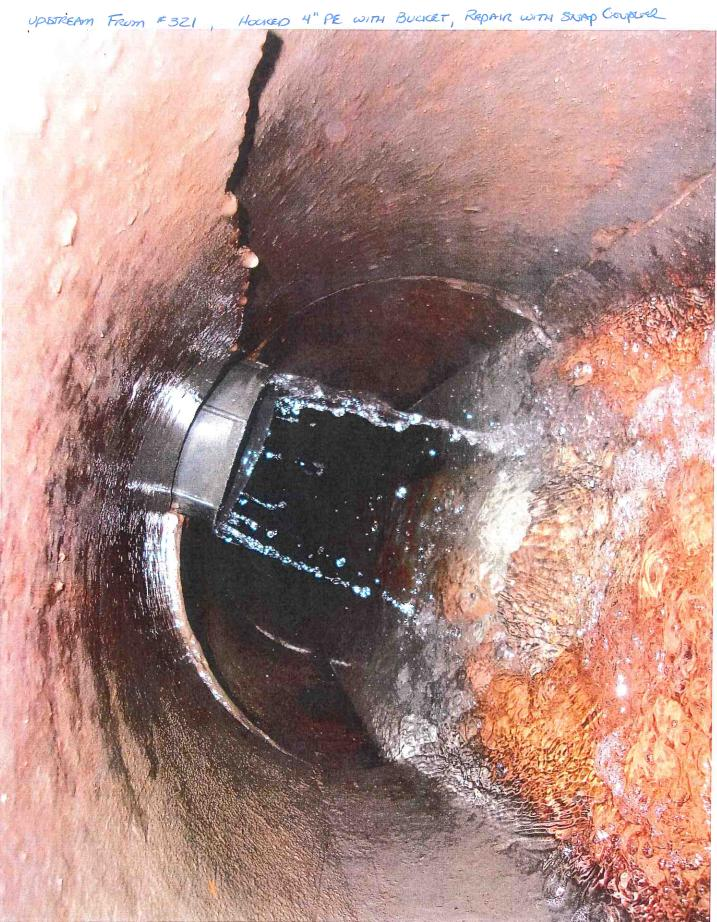


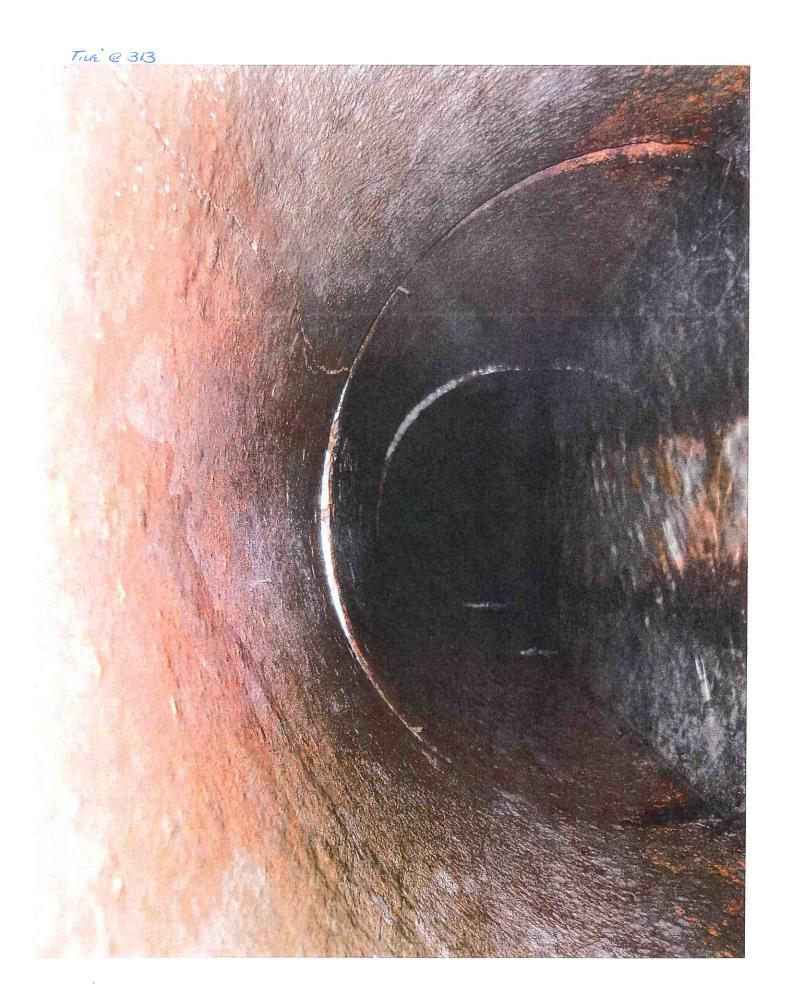
























Bow-out Hare @ # 340





CONSTRUCTION ENGINEERING OBSERVATION REPORT	DATE:
PROJECT NUMBER: 6735	DAYS OF WEEK:
COUNTY, ROUTE, ROAD: DD9 CATS	SHEET NO.
LOCATION: <u>SE 14 SECG - 88 - 21</u>	

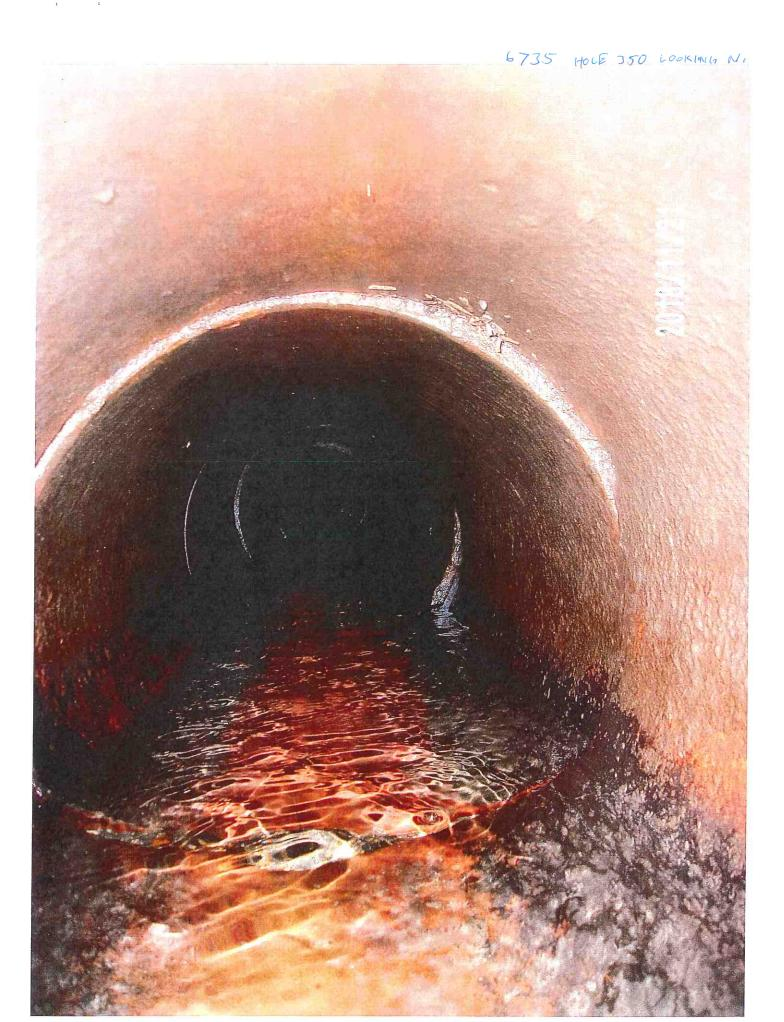
DESCRIPTION OF WORK AND MATERIAL USED FOR EACH OPERATION, INCLUDING CONTRACTOR/SUB

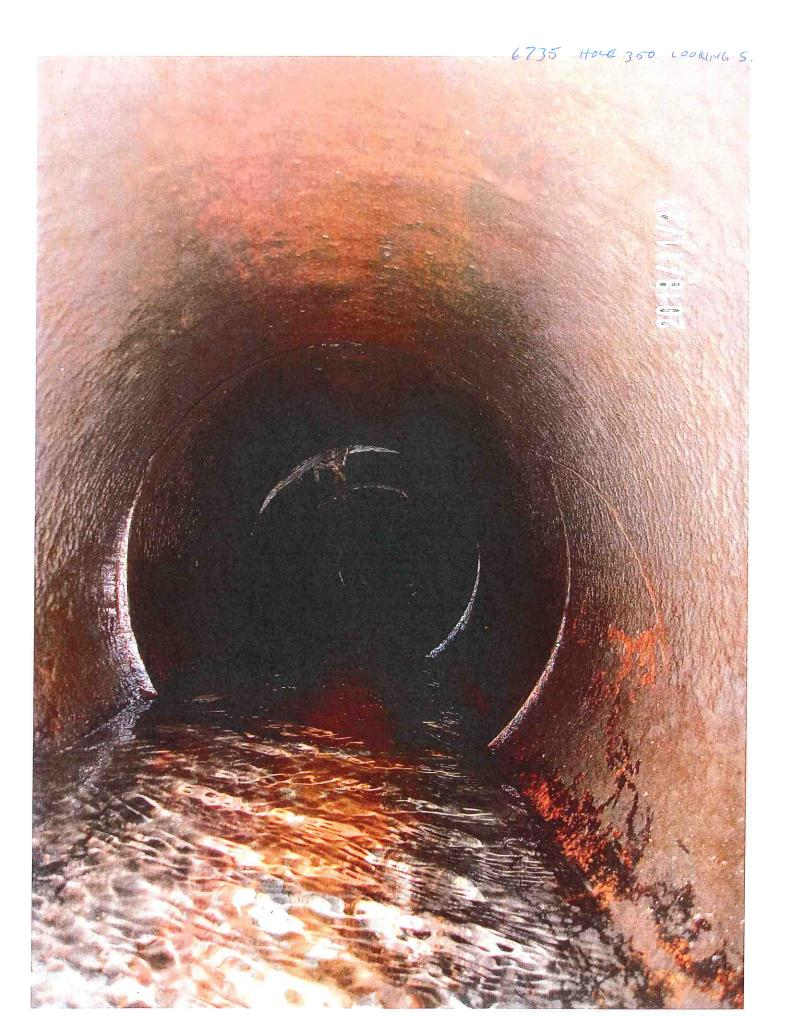
11-21-18 SMTWTFS


OF


930 SET UP BASE # 87 / 1000	
\$1.45 ARAINED ON SIFE I MAN IN BACKHOE	
10:00 OPENED HOLE #350 3"-4" CLEAN WATER FLOWING	
THROUGHEINE	
INTAKE # 341 CONC INTAKE MIN GOOD CONDITION	
W/ G" CLAY RUNNING NW DRY BEEHIVE OM	
TOP IS BROKEN	
0:45 OPENED HOLE # 354 CONTRACTOR BROKE 1	
PIECE OF TILE WI BACK HOE BOTH TILE UP	
+ DOWN STREAM HAVE & MUTIPLE LADERAL	
CRACKS TILE IS FLOWING 3"-4" CLEAN	
WATER LOCATED TO THE OPEN THE @ #344	
11100 HOLE 344 DOWN STREAM IS HALF FULL OF	
PIRT UPSTREAM IS 3/4 FULL ROCK W/A	
TRICKLE OF WATER, WATER ATTHIS SPOT	;
15 SLOW MOUNG @ 7" DEEP	
11:45 PICKED UP BASE + LEFT SITE	
LEE SAID TO TEMPORARILY PATCH POTHOLES AND FILL	
THE HOLES IN, RANDY SAID HE WOULD DO IT FRIDAY	
I Certify that the work described in this report was incorporated into this contract unless otherwise noted.	
Observer's Signature: Date Prepared: $ -z - $	
Date Reviewed	


Users\Ryken Standard Forms and Procedures\Company Forms\Construction Engineering Observation Report (1)




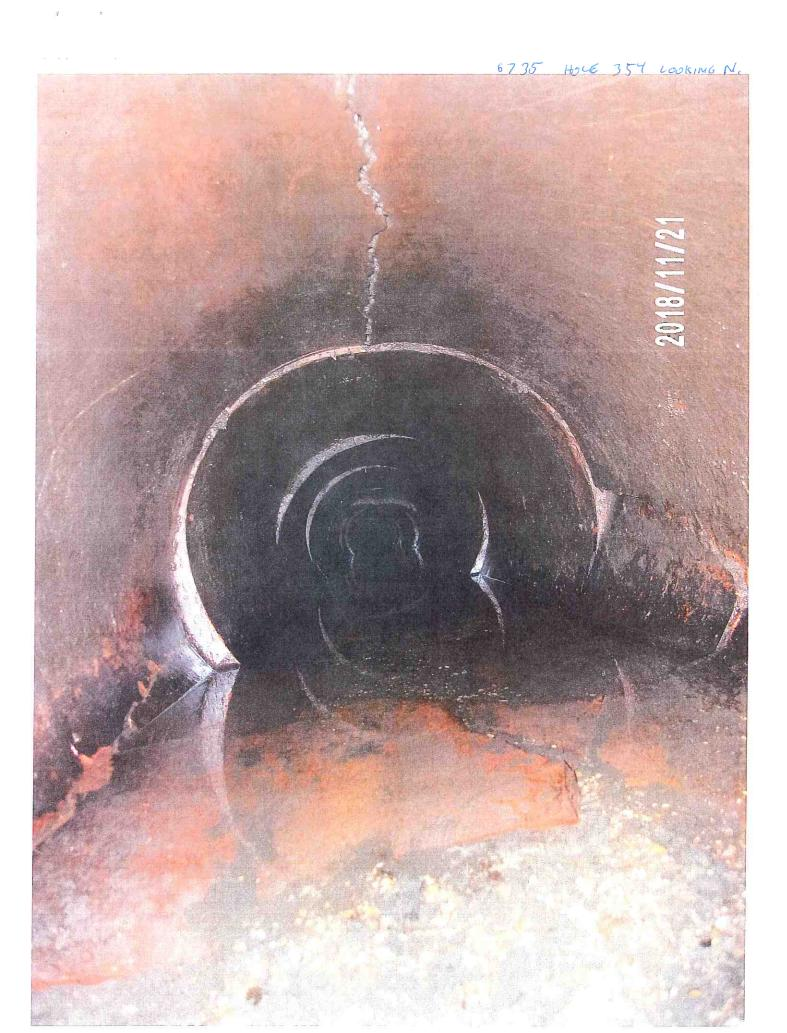


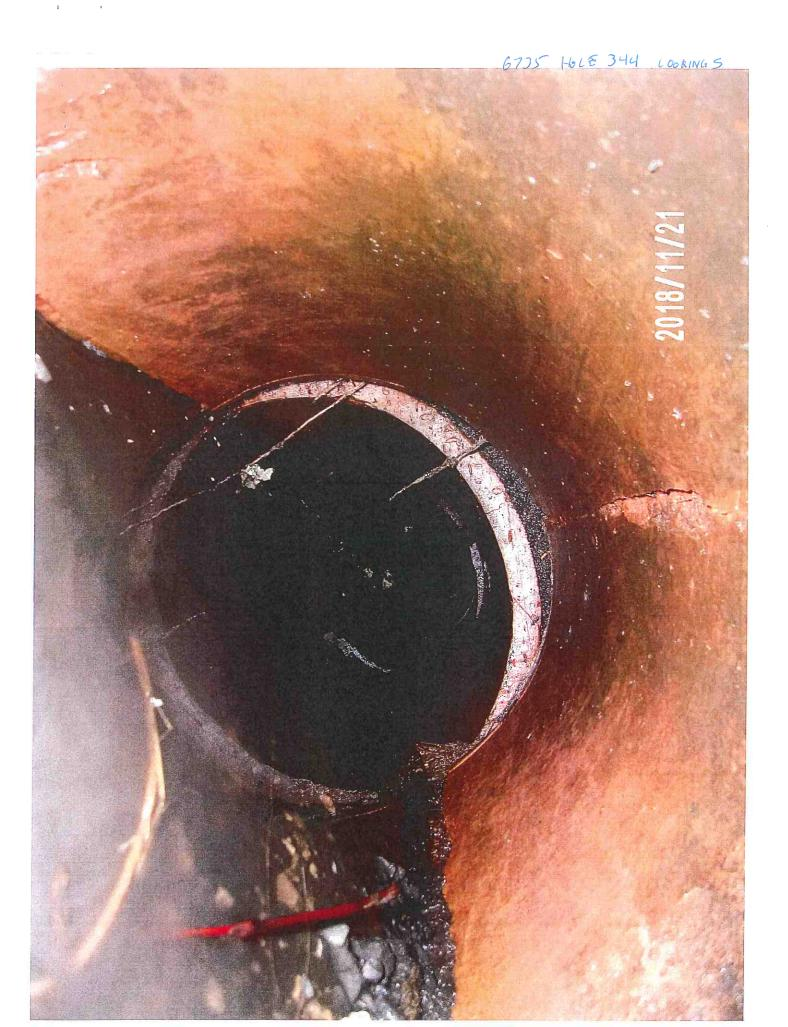















CONSTRUCTION ENGINEERING OBSERVATION REPORT	DATE:	11/23/18
PROJECT NUMBER:	DAYS OF WEEK: SHEET NO.	SMTWTES OF
COUNTY, ROUTE, ROAD: LOCATION: ROBERTS FROM, N. OF 025	•	C
DESCRIPTION OF WORK AND MATERIAL USED FOR I NAME, ITEM NO. AND LOCATION	I EACH OPERATION, INCL 1960 - Stowers , 35°, Br	•
ARRIVED C. JUB C. 9:30, No CREW ON ZMAN CREW ARRIVED C. 101.00 A.M. ST	5077.	/
6" × 6" HOLES IN THE BY LANGING A 12"	"x 12" PIECE OF DUAL	WALL AND FABRIC
-OURR HOLK AND BACKFILLING WITTO NO CO RONAL BRUNN SAMP HE WARD NOT do	THIS LONGAR ZO'	Repair WHEAR
The is Ful OF DAT, He count Get, LEFT JUB @ 10:30 For DD 125 W	Any pipt Tophy.	·
		J
	•	
	۱ 	
		· .
		-
- -		
	······	· · · · · · · · · · · · · · · · · · ·
•		

I Certify that the work described in this report was incorporated into this contract unless otherwise noted.

 Observer's Signature:
 Date Prepared:
 11/23/18

 Reviewed by:
 Engineer
 Date Reviewed


.

.

Users'Ryken Standard Forms and Procedures'Company Forms'Construction Engineering Observation Report (1)

....





1		本注一者		
CONSTRUCTION OBSERVATION		NG	DATE:	11/26/2018
PROJECT NUMBER:		RDIN COUNTY DRAINAGE 229	DAYS OF WEEK:	SMTWTFS
COUNTY, ROUTE, ROAD:	DD#9	<u>wo#</u> 229	SHEET NO.	OF
LOCATION: MORTH OF COHU	Y DOZS &	HAVE INTERS	ECTION & WINDY	WITH LIGHT FLURRIES.
L			<i>C</i> .	CONTRACTOR OF CHAINS

DESCRIPTION OF WORK AND MATERIAL USED FOR EACH OPERATION, INCLUDING CONTRACTOR/SUB NAME, ITEM NO. AND LOCATION

8:50 RAN A.M. D MED MB DRAR REPA DD# 15 8:55 A 9:00A.M OBSERI TO NG OIA DI on Oi 9:20 9:50 OB AR RIVED on NICK ANIDU 58 SIA PLUGGE REL ; INTO GENERATO 10:44 KHOE RUNWING LIAD B AC 1:00 PUND CLAU TILE THEW 6000 WEDA REPAIR MPERATURE P WARMER LIHE WI ARE 11:00 A.M. OBSERVER SITE, CREW WAS MEASURING UP PIPE NEEDED FOR TEMPORAT LEFT I Certify that the work described in this report was incorporated into this contract unless otherwise noted. Observer's Signature: Date Prepared: 26 Reviewed by: Engineer Date Reviewed . <u>1</u>. -

Users\Ryken Standard Forms and Procedures\Company Forms\Construction Engineering Observation Report (1)

CONSTRUCTION ENGINEERING OBSERVATION REPORT	DATE:	11/29/18
PROJECT NUMBER: COUNTY, ROUTE, ROAD:	DAYS OF WEEK: SHEET NO.	SMTWEFS
LOCATION: <u>D25 AND HAVE.</u> NECTH, UPISR		
DESCRIPTION OF WORK AND MATERIAL USED FOR NAME, ITEM NO. AND LOCATION Parry Survey.	-	UDING CONTRACTOR/SUE
APRILID & JOB SITE C 10:00 AM,		O SALD AR WON'T
BE THERE TIL 12:00 NOON. LEFT FOR D ARRIED BOCK @ JOB DD9 @ 11.		
12:13 P.M. REMOY AND NICK SHOWS UP WIT	71 PARTS TO REDAR 4"	ROSTIC THE
ACCEDENTALLY HOOKED dURING EXPLORATION dis WENT BACK TO CRT PARTS FOR A 5', CF	@ #321 BUT ITS But ITS ANJ USED	A. 5", RANDY . A 2', DIFLE OF
6" duar wave SLID OVER. THE 5" SINGLE O		
THEY ALSO PUT A CHNNK OF DURE WALL PMP PILES OF SIRT ARE FROZEN, I'THICK. HARE		How Prop Druck Mup.
1:30 P.M. WENT TO HOLE #354 WITH BROKEN		75" OF BROKEJ GAN
THE AND REPARED IT WER 15" dura What HE		
3:00, CREW IS done with Repaires For	Texolog. Romas Breen	N SAID HopsForry
TARY WILL ROCK AND ROTE TO OPPORTOW.	1	
· · · · · · · · · · · · · · · · · · ·		
	· · · · · · · · · · · · · · · · · · ·	
		·
·		
-		
-	· ·	
-	-	
·		
I Certify that the work described in this report was incorporated	l into this contract unless othe	twise noted.
	Date Prepared:	79/18
Reviewed by:	Engineer	<u>et floe</u>
	I	Date Reviewed


Users\Ryken Standard Forms and Procedures\Company Forms\Construction Engineering Observation Report (1) •

.

1.


-

.












CONSTRUCTION OBSERVATION		DATE:	3/8/19
PROJECT NUMBER: COUNTY, ROUTE, ROAD: LOCATION:	6735 DD 9 HARDIN	DAYS OF WEEK: SHEET NO.	SMTWTES

DESCRIPTION OF WORK AND MATERIAL USED FOR EACH OPERATION, INCLUDING CONTRACTOR/SUE NAME, ITEM NO. AND LOCATION LOUDY FOGGY, 25°, WIND FROM S.E., RAIN PREDICTED 1/2 OF SNOW ON GROWND, LOTS OF ICE TOMORROW For 2' OF FROZEN EARTH IN FIELDS SUTE @ "RACINE" GHOST TOWN. 8130 CONTRACTOR ARRIVAN McDoweu BACK HOR. TIRE 15 TA ARE ON SITE REPAIR PERMANENTLU 14" CLAY THE Exposed By RANGE BROWN) ALREAL A CONC. COLLARS. BARR 70 Rouk GAT HOPE 15" HOPE DUAL MINIMUM Rocal OURA Convections. BACK FIL MATTA WAN 70 Por Br To FROZ A LATRA HAVE REDORD 10moskow Couro TIG TAIS WASH) nors #340 KAMPA BROWN Swaw. L ROCK @ K IS IN RACE 11:30 A.M. BERDING 18'4" BETWEEN ENDS ON CLAU TILE JIM IS BRINGE STICKOF 15, 5 TON ROCK FARRY 12 BAGS CONC wira MESH I TON + OF EXISTING ON . FROM RAWAY BROWN 346 BASE BOCK IN F 183 THE IN PLACE 1 BACK FILKO 41.TH Rock. FROZEN CIRT PILE atten TODAY 334 BAUGHOF = ACTION NEEDED URTHAR 338 a)me. Meri 331 183 QUAL WALL 15" HOPE 12 BAGS Cour. I Certify that the work described in this report was incorporated into this contract unless otherwise noted. Observer's Signature Date Prepared: 3/8 Reviewed by: Engineer Date Reviewed

Users\Ryken Standard Forms and Procedures\Company Forms\Construction Engineering Observation Report (1)









CONDITIONS & TOG SITE





LOADING UP 12 13AGS Core. For 3/4 Cours







PLACING ROCK AROUND 15" HOPE





•		
CONSTRUCTION ENGINEERING OBSERVATION REPORT	DATE:	4/3/
PROJECT NUMBER:	DAYS OF WEEK:	SMTWI
6735	- SHEET NO.) OF
COUNTY, ROUTE, ROAD:		Prostantine and Constantine and Annual Annual
LOCATION:		
DESCRIPTION OF WORK AND MATERIAL USED FOR		LUDING CONTRACT
DROVE IN OFF Co. Huy @ 009	TE MUDDY TO drug	et lluie
PILL OF CURT IS GOVE, HOLE MUST BE FILLE	D. HODEFULLY THEIR	HAD ENDUCH du
	FERMED THAT HOLE WAS	Files And No
IMPORTED dIRT NEEDED.		
·		
-		
· · · · · · · · · · · · · · · · · · ·	•	
		<u> </u>
	· · · · · · · · · · · · · · · · · · ·	•
	۹	·
		•
		·
	·	
-	·	
-	·	
		•
	· · · · · · · · · · · · · · · · · · ·	
a that the second is the second secon	<u></u>	л т
Certify that the work described in this report was incorpora		inerwise noted.
Observer's Signature:	Date Prepared:	1/3/19
Reviewed by:	Engineer	•
		Date Reviewed

Users\Ryken Standard Forms and Procedures\Company Forms\Construction Engineering Observation Report (1)

•

3,3618723.499,4931323.978,1161.577,CONMON 8005 4,3624567.908,4967262.956,1167.807,CP 3/4 .5DOWN 300,3629737.028,4962244.618,1146.788,GS FO 301,3629822.903,4962308.404,1146.891,FNL RR 302,3629791.707,4962284.913,1147.160,FNL RR 303,3629758.052,4962260.329,1146.995,FNL RR 304,3629753.034,4962225.981,1147.279,GS TILELOCATE 305,3629774.811,4962248.609,1146.216,GS TILELOCATE 306,3629802.148,4962282.548,1146.295,GS TILELOCATE 307,3629810.400,4962298.964,1147.030,GS TILELOCATE 308,3629822.735,4962312.159,1147.277,GS TILELOCATE 309,3629859.081,4962343.846,1146.943,GS TILELOCATE 310,3629870.624,4962355.908,1146.838,GS TILELOCATE 311,3629891.427,4962375.437,1146.813,GS TILELOCATE 312,3629925.863,4962404.629,1146.573,GS TILELOCATE 313,3629938.454,4962416.585,1137.943,FL 18"CLAYTILE 314,3629966.977,4962450.914,1146.365,GS TILELOCATE 315,3630000.822,4962485.614,1146.076,GS TILELOCATE 316,3630032.434,4962523.364,1146.174,GS TILELOCATE 317,3630060.547,4962561.809,1146.201,GS TILELOCATE 318,3630086.093,4962598.790,1146.213,GS TILELOCATE 319,3630110.060,4962639.449,1146.103,GS TILELOCATE 320,3630134.112,4962679.895,1146.022,GS TILELOCATE 321,3630145.419,4962699.671,1138.867,FL 15"CLAYTILE 322,3630165.561,4962736.783,1146.293,GS TILELOCATE 323,3630184.950,4962772.002,1146.211,GS TILELOCATE 324,3630209.546,4962815.860,1146.642,GS TILELOCATE 325,3630233.486,4962858.464,1146.934,GS TILELOCATE 326,3630260.767,4962906.353,1147.113,GS TILELOCATE 327,3630284.883,4962948.292,1147.262,GS TILELOCATE 328,3630309.102,4962994.641,1147.441,GS TILELOCATE 329,3630329.428,4963029.441,1147.266,GS TILELOCATE 330,3630340.493,4963046.219,1139.845,FL 15"CLAYTILE 331,3630387.704,4963129.871,1140.181,FL 15"CLAYTILE 332,3630393.247,4963137.165,1146.271,GS TILELOCATE 333,3630413.212,4963174.386,1146.167,GS TILELOCATE 334,3630437.412,4963217.367,1146.018,GS TILELOCATE 335,3630463.134,4963259.309,1146.716,GS TILELOCATE 336,3630485.395,4963300.163,1146.670,GS TILELOCATE 337,3630507.477,4963337.687,1146.238,GS TILELOCATE 338,3630526.017,4963368.056,1146.568,GS TILELOCATE 339,3630540.580,4963386.775,1146.581,GS TILELOCATE 340,3630555.208,4963401.223,1140.781,FL 15"CLAY@BLOWOUT 341,3630929.429,4963280.734,1143.344,FL INTAKE BEEHIVE 342,3630928.602,4963282.665,1145.920,GS 343,3631016.362,4963171.872,1146.759,FNL RR 344,3631020.255,4963167.827,1142.396,FL 15"CLAYTILE 345,3630999.195,4963158.235,1146.570,GS FO 346,3630614.913,4963420.609,1145.835,GS TILE LOCATE 347,3630650.646,4963417.231,1146.017,GS TILE LOCATE 348,3630708.938,4963395.887,1146.757,GS TILE LOCATE 349,3630756.966,4963375.972,1147.574,GS TILE LOCATE 350,3630790.418,4963361.690,1141.512,fl clay 15" 351,3630800.420,4963356.626,1146.844,GS TILE LOCATE 352,3630850.131,4963334.822,1146.385,GS TILE LOCATE 353,3630901.850,4963302.566,1146.282,GS TILE LOCATE 354,3630917.044,4963287.278,1141.856,fl clay 15" 355,3630925.850,4963277.378,1145.963,GS TILE LOCATE 356,3630967.858,4963229.027,1146.672,GS TILE LOCATE 357,3631010.898,4963176.712,1146.134,GS TILE LOCATE 358,3631028.257,4963156.684,1146.702,GS TILE LOCATE 359,3631042.449,4963139.401,1150.590,GS TILE LOCATE 8016,3618659.060,4946889.650,1169.720,GPS MON 8016 GNSS, 3618659.060, 4946889.650, 1169.720, Autonomous Setup